







#### General Manager's Report Item 27:

Status Report on Cal-Am Compliance with SWRCB Orders and Seaside Basin Decision as of June 1, 2021

Meeting Date: June 21, 2021 Staff contact: David J. Stoldt



# Actual versus Target Production Oct – May Water Year 2021 (All Values in Acre-Feet)



	MPWRS						
	Carmel	Seaside Groundwater Basin			MDWDC		
Year-to-Date	River		Laguna	Ajudication	MPWRS Total		
Values	Basin <sup>2, 6</sup>	Coastal	Seca	Compliance	10001		
Target	3,485	873	0	873	4,358		
Actual <sup>4</sup>	3,033	909	109	1,018	4,050		
Difference	452	-36	-109	-145	308		
WY 2020 Actual	4,914	1,349	190	1,538	6,452		

- 1. This table is current through the date of this report.
- 2. For CDO compliance, ASR, Mal Paso, and Table 13 diversions are included in River production per State Board.
- 3. Sand City Desal, Table 13, and ASR recovery are also tracked as water resources projects.
- 4. To date, 66 AF and 17 AF have been produced from the River for ASR and Table 13 respectively.
- 5. All values are rounded to the nearest Acre-Foot.
- 6. For CDO Tracking Purposes, ASR production for injection is capped at 600 AFY.
- 7. Table 13 diversions are reported under water rights but counted as production from the River for CDO tracking.



## Actual versus Target Production Oct – May Water Year 2021 (All Values in Acre-Feet)



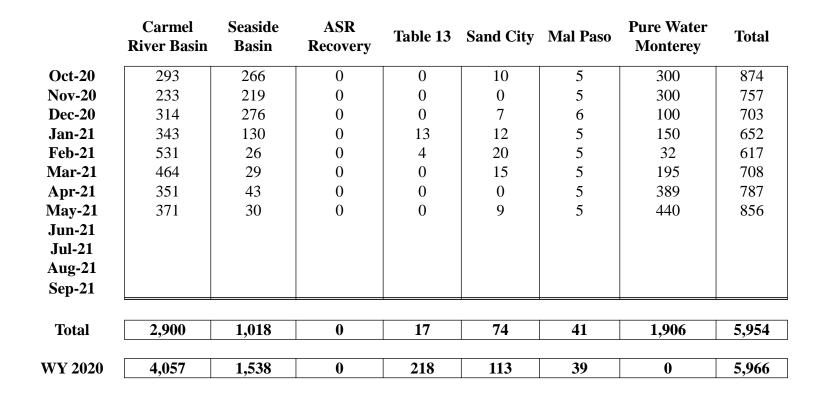
Water Projects and Rights								
Year-to-Date	ASR	Table 13 <sup>7</sup>	Pure Water		Water Projects and Rights Total			
Values	Recovery		Monterey	City <sup>3</sup>				
Target	0	114	1,663	200	1,977			
Actual <sup>4</sup>	0	17	1,906	74	1,996			
Difference	0	97	-243	126	-19			
WY 2020 Actual	0	218	0	113	331			

- 1. This table is current through the date of this report.
- 2. For CDO compliance, ASR, Mal Paso, and Table 13 diversions are included in River production per State Board.
- 3. Sand City Desal, Table 13, and ASR recovery are also tracked as water resources projects.
- 4. To date, 66 AF and 17 AF have been produced from the River for ASR and Table 13 respectively.
- 5. All values are rounded to the nearest Acre-Foot.
- 6. For CDO Tracking Purposes, ASR production for injection is capped at 600 AFY.
- 7. Table 13 diversions are reported under water rights but counted as production from the River for CDO tracking.



### Production for Customer Service for Cal-Am: Water Year 2021 (All Values in Acre-Feet)





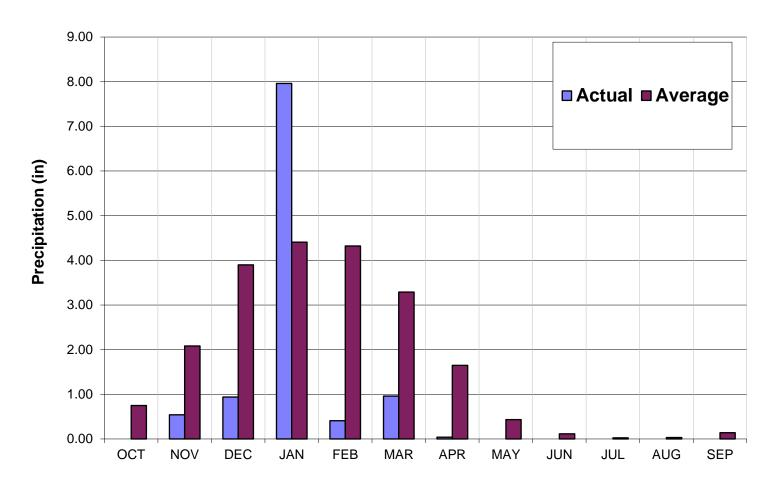
<sup>1.</sup> This table is produced as a proxy for customer demand.

<sup>2.</sup> Numbers are provisional and are subject to correction.



# Monthly Recorded Rainfall at San Clemente Rain Gage: Water Year 2021

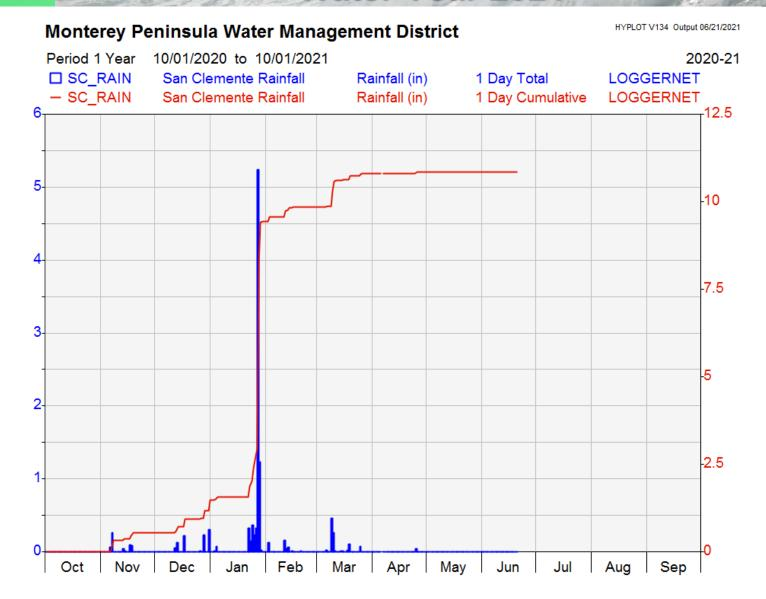






## Daily Rainfall Recorded at San Clemente Rain Gage: Water Year 2021







#### Estimated Unimpaired Carmel River Flow at Sleepy Hollow Weir: Water Year 2021



